


Orienteering Event Safety Plan Wild Horse Trailhead

Wild Horse Trailhead Tonto National Forest, Arizona




Event Director	Cell:	
Cell Reception	Coverage maps indicate cell phone reception is 2 to 4 bars. 911 reception is available along the Bush Highway. Limitation to coverage is possible depending on the user's location in drainages surrounding the trailhead.	
Emergency Medical Service	Ambulance Police Fire Search	911 (reception is spotty and unreliable)
For Responders	Event Location - Registration Table Small gravel parking area on the south side of the Bush Highway approximately 0.4 miles east of milepost 23.	
Event Location (UTM)	UTM 12N, 438686E, 3709729N	
Event Location (Lat/Long)	33.525387, -111.660289 33°31'31.39"N 111°39'37.04"W	
Event Location (Directions)	 East Valley North on Power Road until it turns into Bush Hwy. Continue east on the Bush Hwy 0.4 miles past milepost 23 to the Wild Horse Trailhead parking. The parking area is on the south side of the road. 	
Contacts		
Local Emergency Room Hospital	Dignity Health AZ General Hospital (480) 398-7340 Emergency Room-Mesa 1833 N Power Rd, Mesa, AZ 85205	Approximately 6.1 miles Directions: see Attachment 1
Park Ranger	Mesa Ranger Station (480) 610-3300 - non emergency 5140 E Ingram St, Mesa, AZ	
Police Department	Apache Junction Police Department, (480) 982-8260 – non emergency 1001 N Idaho Rd, Apache Junction, AZ	
Fire Department	Apache Junction Fire District Station 261, (480) 982-4440 1135 W Superstition Blvd, Apache Junction, AZ	

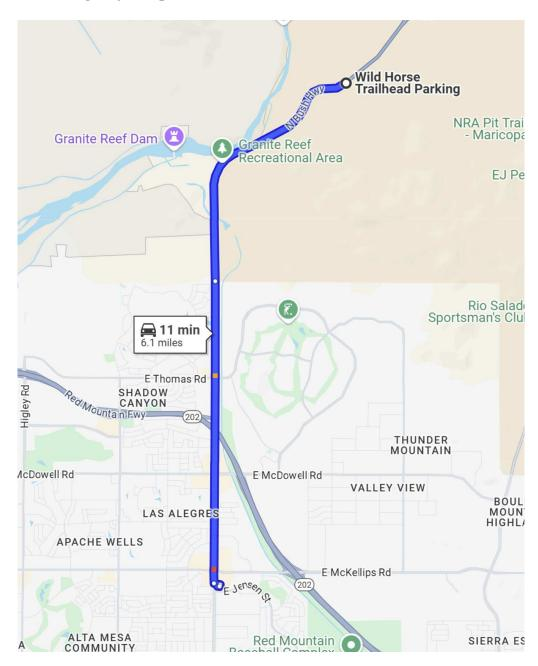


Orienteering Event Safety Plan

Wild Horse Trailhead Tonto National Forest, Arizona



Attachment 1 Map to Local Emergency Hospital



Page 2 of 2